





For more information, please contact:

GeoSpatial Solutions Business Development

Gary Outlaw, GISP Vice President Direct: 303-353-3901 Cell: 303-520-4719 gary.outlaw@merrick.com

North American Markets

Torin Haskell, GISP Business Development Director Direct: 303-353-3610 Cell: 719-200-6215 torin.haskell@merrick.com

Commercial Markets

Bill Emison
Senior Account Manager
Direct: 303-353-3634
Cell: 303-884-6004
bill.emison@merrick.com

Defense/Intelligence Markets

Trey Howell, GISP Defense Solutions Manager Direct: 303-353-3759 Cell: 719-648-5601 trey.howell@merrick.com

Latin American Markets

Juan Carlos Sanchez Business Development Director Central and South America Direct: 303-353-3940 Cell: 303-478-5003 j.c.sanchez@merrick.com Engineering
Architecture
Design-Build
Surveying
GeoSpatial Solutions







OVERVIEW

OFFICE LOCATIONS

Colorado

Georgia

New Mexico

Tennessee

Texas

Canada Mexico

RELEVANT MARKETS

Merrick's full-service geospatial solutions team meets the planning, acquisition, mapping, documentation, and application needs of a variety of markets.

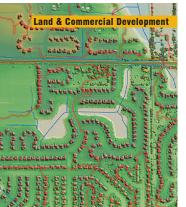
Since its founding in 1955, Merrick has been a pioneer in advanced mapping technologies, services, and products. From involvement in

outstanding client service, product quality, and innovation.


light detection and ranging (LiDAR) and digital imagery to hyperspectral


imagery and multi-sensor data fusion, Merrick is continually recognized for

- Energy
- Security
- Government
- Infrastructure



ense & Intelligence Agencies





Beginning-to-end services are what you'll experience with Merrick. The firm provides project planning, multisensor data acquisition, and data processing and integration - all supported by advanced technical resources and personal client service.

SERVICES


- LiDAR
- Hyperspectral imagery
- Ortho imagery
- Multi-sensor data fusion
- Terrestrial scanning
- Surveying
- · Satellite imagery
- MARS® software
- · Application development

BUSINESS PARTNERS

- Blue Marble Graphics
- DigitalGlobe
- . Environmental Systems Research Institute (ESRI)
- ERDAS
- GeoEye

CORPORATE OVERVIEW

Merrick & Company, an employee-owned geospatial solutions, surveying, engineering, architecture, and designbuild firm, serves domestic and international clients in the geospatial/mapping, infrastructure, security, energy, and life sciences markets. Merrick maintains eight offices in the US as well as offices in Canada and Mexico.







- · American Congress on Surveying and Mapping (ACSM)
- · American Society for Photogrammetry and Remote Sensing (ASPRS)
- · Association of State Floodplain Managers (ASFPM)
- Management Association for Private Photogrammetric Surveyors (MAPPS)
- National States Geographic Information Council (NSGIC)
- Urban and Regional Information Systems Association (URISA)
- US Geospatial Intelligence Foundation (USGIF)